



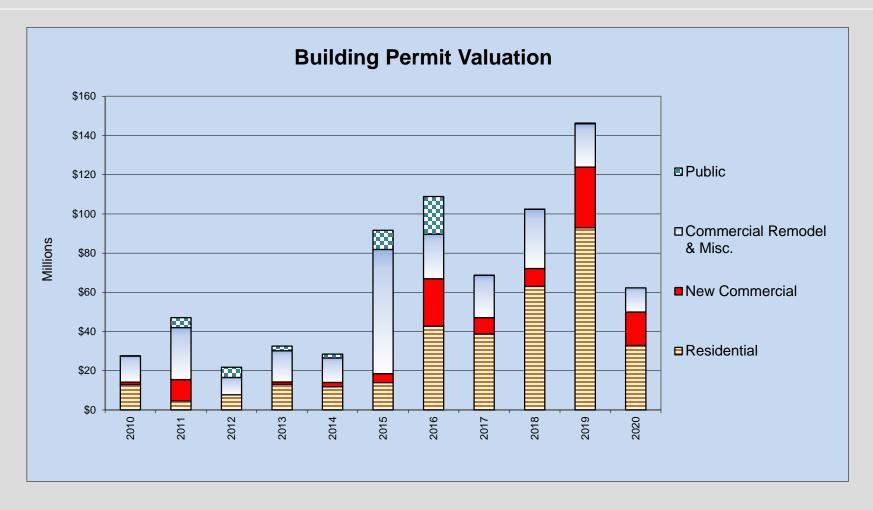
# JULY 2020

This condensed report provides information regarding new zoning applications and new development applications that may be of interest to the public. For the latest status on all projects, go to <a href="http://gis.carson.org/developmentmap">http://gis.carson.org/developmentmap</a> for the development status map.

### Community Development Department

Updated July 2, 2020

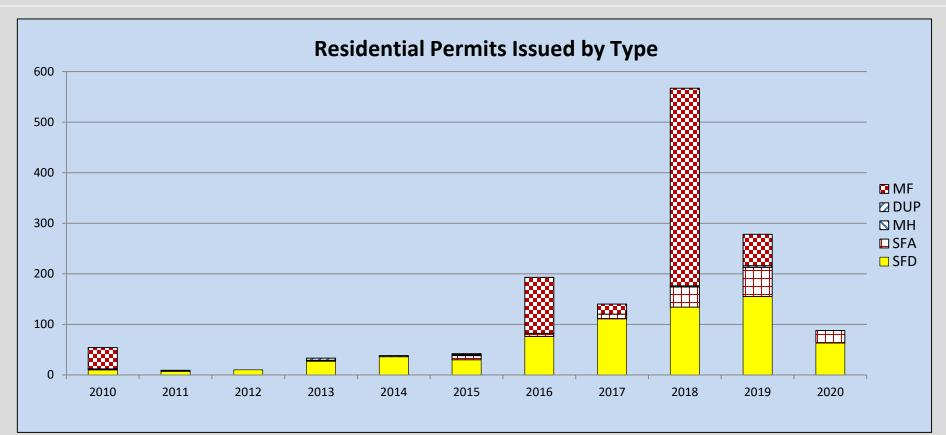
# BUILDING PERMIT ACTIVITY REPORT



- Through June 2020
- June 2020 Total Permit Valuation: \$4.0 million
- 2020 YTD total: \$62.3 million

#### Updated July 2, 2020

# BUILDING PERMIT ACTIVITY REPORT



- 2020 YTD Total: 88 units
- June 2020 Total Housing Unit Permits:
  - 5 Single Family Detached

SFD – Single Family Detached

- SFA Single Family Attached
- MH Manufactured Home
- DUP Duplex
- MF Multi-Family (3+ attached units)

### Community Development Department

#### Updated July 2, 2020

## UNDER ZONING REVIEW

### 6100 Goni Road

A five-year review of a previously approved Special Use Permit (SUP-04-095) granted to Cinderlite for an extraction operation on property zoned Public Regional (PR) and Conservation Reserve (CR).



Scheduled for review by the Planning Commission on July 29, 2020.

Project Status Updated July 2, 2020

## UNDER ZONING REVIEW

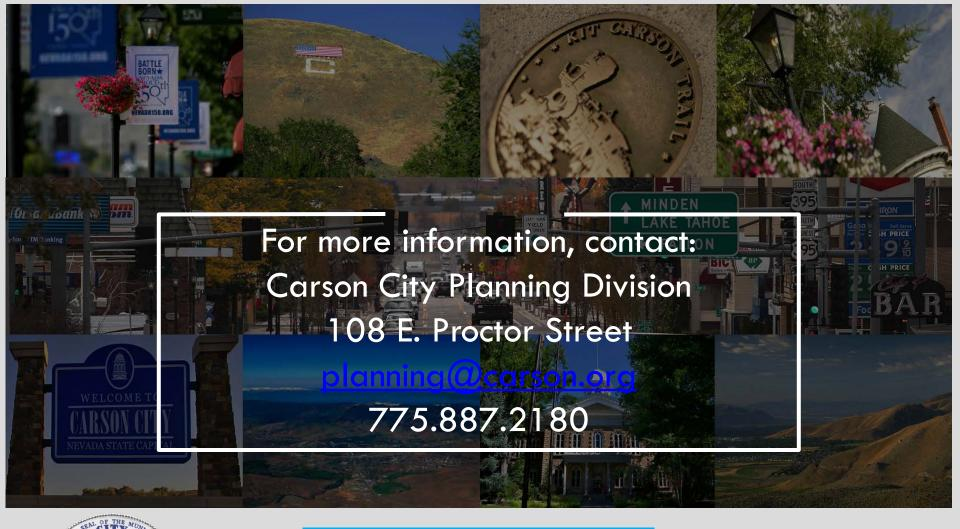
### 1881 North Winnie Lane

A request for a Special Use Permit to construct a 144 square foot well house with a 102 square foot generator on property zoned Single Family 2 Acre (SF2A).



Scheduled for review by the Planning Commission on July 29, 2020.

Project Status Updated July 2, 2020



## JULY 2020

Foundation of the second secon

Go to <u>http://gis.carson.org/developmentmap</u>

for the status map of current projects